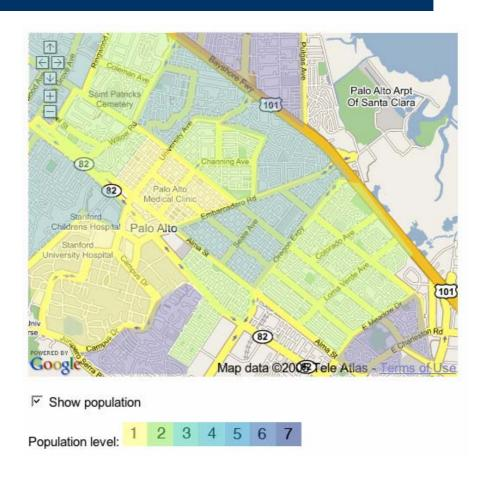
Area-based Google Maps Mashup

Ducky Sherwood

Project Goal: Google Maps mashup

- Colors areas based on what the population is in that area
- US Census Bureau data
- First areabased?



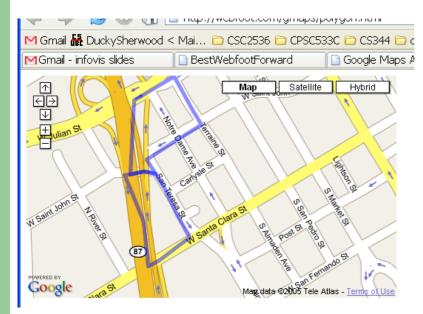
Anticipated Challenges

- Extract polygon coordinates from shapefile
- Extract population data
- Create semi-transparent PNG file
- Aggregate data (for zooming)
- Integrate with Google Maps
- Speed, speed, speed
- Inevitable configuration/integration issues

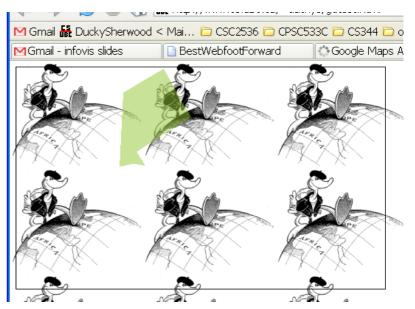
Planned status - done

- Extract one polygon (one census tract)
- Extract population data for that polygon
- Create a PNG file with that polygon transparently colored.

Proof of transparent polygon



Reference – Gmaps lat/long



Created - pixel-based

Challenges

Census data file format cryptic
Static vs. dynamic libs issue
Poor DB tools in Shapefile lib